GRANT OF EASEMENT

THIS GRANT OF EASEMENT is made effective this <u>14th</u> day of <u>May</u>, 2010, by **HARTS ROAD**, LLC, a Florida limited liability company ("Grantor") and **BOARD OF COUNTY COMMISSIONERS, NASSAU COUNTY, FLORIDA, a political subdivision of the State of Florida**, ("Grantee").

This Grant of Easement shall be binding upon, and inure to the benefit of the parties hereto, and their respective successors in interests and/or assigns.

RECITALS:

A. HARTS ROAD, LLC is the owner of the land described in Exhibit "A", attached hereto and made a part here of by this reference ("the Easement Lands");

B. The Easement Lands are adjacent to William Burgess Boulevard, a public right of way.

C. HARTS ROAD, LLC, desires to grant a perpetual, exclusive easement over the lands described in Exhibit "A" (the "Easement Lands") to the BOARD OF COUNTY COMMISSIONERS, NASSAU COUNTY, FLORIDA, for the benefit of the right of way known as William Burgess Boulevard, and for purposes of drainage and any use consistent therewith.

NOW THEREFORE, for and in consideration of the mutual covenants and conditions contained herein, the parties hereby agree as follows:

1. <u>Recitals</u>. The recitals contained hereinabove are true and correct and are incorporated herein by this reference and made a part hereof.

2. <u>Creation of Easement</u>. HARTS ROAD, LLC, as owner of the lands described in Exhibit "A", hereby grants a perpetual exclusive easement for the purpose of drainage to the BOARD OF COUNTY COMMISSIONERS, NASSAU COUNTY, FLORIDA, over and across the lands described in Exhibit "A" for the benefit of the right of way known as William Burgess Boulevard, a public right of way, for the purposes of drainage and for any use consistent therewith.

3. <u>Exclusive Easement</u>. The easement granted herein is exclusive for the BOARD OF COUNTY COMMISSIONERS, NASSAU COUNTY, FLORIDA, for its use and benefit. The Grantor reserves the right to use the easement for any purpose not inconsistent with the Grantee's use of this easement.

INSTR # 201015857, Book 1683, Page 382 Pages 4 Doc Type EAS, Recorded 06/16/2010 at 03:03 PM, John A Crawford, Nassau County Clerk of Circuit Court Rec. Fee \$35.50 #1

R 35.50

4. <u>Indemnification</u>. As a condition of the granting of this easement, Grantee agrees to indemnify and hold harmless the Grantor from any liability, claims, damages and expenses, including reasonable attorneys' fees and costs, that Grantor might or may incur in connection with the use by Grantee, its successors and/or assigns, of the easement granted herein.

5. <u>Termination</u>. This easement is perpetual, and may be terminated only by the written agreement of the parties, or their respective successors or assigns.

IN WITNESS WHEREOF, the parties to this Easement Agreement have caused this instrument to be executed by its authorized officers, managers or partners, effective on the date first written above.

HARTS ROAD, LLC, a Florida limited Liability company

By: F. Miller Investments, Inc., orida corporation, Manager っ By: David F. Miller, Jr., President

STATE OF FLORIDA

COUNTY OF NASSAU

The foregoing instrument was acknowledged before me this $\underline{\mu}$ day of $\underline{\mu}$, 2010, by David F. Miller, Jr., the President of D. F. Miller Investments, Inc., a Florida corporation, Manager of HARTS ROAD, LLC., who is personally known to me, or who have produced as identification.



mant

Notaty Public MARY J. GASK. W My Commission Expires: NON 14, 2010

LEGAL DESCRIPTION 15 FOOT DRAINAGE EASEMENT PREPARED FOR NASSAU COUNTY FEBRUARY 23, 2010

A STRIP OF LAND 15 FEET IN WIDTH, BEING A PORTION OF THE JOHN LOWE MILL GRANT, SECTION 42, TOWNSHIP 2 NORTH, RANGE 27 EAST, NASSAU COUNTY, FLORIDA, BEING MORE PARTYCULARLY DESCRIBED AS FOLLOWS:

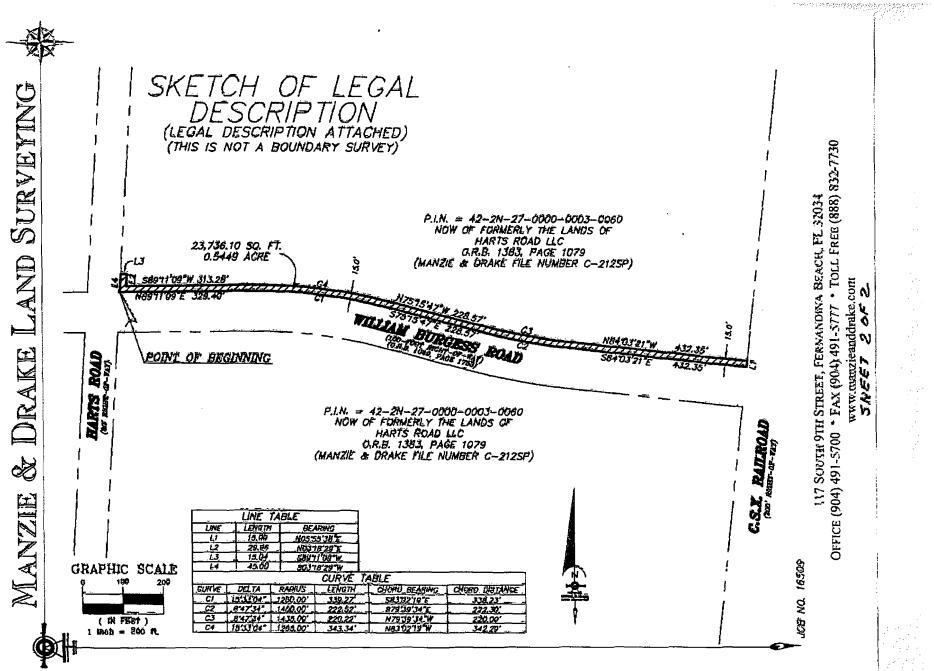
BEGEN AT THE INTERSECTION OF THE NORTHRLY RIGHT-OF-WAY LINE OF WILLIAM BURGESS ROAD (A 100 FOOT RIGHT-OF-WAY) DESCRIBED IN OFFICIAL RECORDS BOOK 1049, PAGES 1753. THROUGH 1755, OF THE PUBLIC RECORDS OF NASSAU COUNTY, FLORIDA AND THE EASTERLY RIGHT-OF-WAY LONE OF HARTS ROAD (AN 80 FOOT RIGHT-OF-WAY) AS NOW LAID OUT AND IN USE: THENCE EASTERLY ALONG SAID NORTHERLY RIGHT-OF-WAY LINE THE FOLLOWING FIVE COURSES: (COURSE NO. 1) NORTH 89°11'09" EAST A DISTANCE OF 329:40 FEET TO THE REGINNING OF A CURVE CONCAVE TO THE SOUTH HAVING A RADIUS OF 1250.00 FEET; (COURSE NO. 2) EASTERLY ALONG THE ARC OF SAID CURVE THROUGH A CENTRAL ANGLE OF 15°33'04", AN ARC DISTANCE OF 139.27 FEET AND BEING SUBTENDED BY A CHORD BEARING SOUTH 83°02'19" EAST A DISTANCE OF 338.23 FEET; (COURSE NO. 3) SOUTH 75°15'47' EAST A DISTANCE OF 228.57 FEET TO THE BEGINNING OF A CURVE CONCAVE TO THE NORTH HAVING A RADIUS OF 1450,00 FEET. (COURSE NO. 4) EASTERLY ALONG THE ARC OF SAID CURVE THROUGH A CENTRAL ANGLE OF 08°47'34", AN ARC DISTANCE OF 222.52 FEET AND BEING SUBTENDED BY A CHORD BEARING SOUTH 79°39'34" EAST A DISTANCE OF 222.30 FEET; (COURSE NO. 5) SOUTH 84°03'21" EAST A DISTANCE OF 432.35 FEET TO INTERSECT THE WESTERLY RIGHT-OF-WAY LINE OF THE CSX RAILROAD (A 200 FOOT RIGHT-OF-WAY) AS NOW LAID OUT AND IN USE; THENCE NORTH 05"55"38" EAST, ALONG SAID WESTERLY RIGHT-OF-WAY LINE OF THE CSX RAILROAD, A DISTANCE OF 15.00 FEET: THENCE WESTERLY ALONG A LINE 15 FEET NORTHERLY OF AND PARALLEL WITH THE NORTHERLY RIGHT-OF-WAY LINE OF SAID WILLIAM BURGESS ROAD THE FOLLOWING FIVE COURSES: (COURSE NO. 1) NORTH 84º03'21" WEST A DISTANCE OF 432.35 FEET TO THE BEGINNING OF A CURVE CONCAVE TO THE NORTH HAVING A RADIUS OF 1435.00 FEET; (COURSE NO. 2) WESTERLY ALONG THE ARC OF SAID CURVE THROUGH A CENTRAL ANGLE OF 08°47'34". AN ARC DISTANCE OF 220.22 FEET AND BEING SUBTENDED BY A CHORD BEARING NORTH 79°39'34' WEST A DISTANCE OF 220.00 FEET; (COURSE NO. 3) NORTH 75°15'47" WEST & DISTANCE OF 228.57 FEET TO THE BEGINNING OF A CURVE CONCAVE TO THE SOUTH BAVING A RADALS OF L26300 FEET. (COURSE NO. 4) WESTERLY ALONG THE ARC OF SAID CURVE THROUGH A CENTRAL ANGLE OF 15°33'04", AN ARC DISTANCE OF 343.34 FEET AND BEING SUBTENDED BY A CHORD BEARING NORTH 83°02'19" WEST A DISTANCE OF 342.29 FEET; (COURSE NO. 5) SOUTH 89°11'09 WEST A DISTANCE OF 313.28 FEET; THENCE NORTH 03°18'29" EAST A DISTANCE OF 29.96 FEET, THENCE SOUTH 89°11'09" WEST A DISTANCE OF 15,04 FEET TO INTERSECT THE EASTERLY RIGHT-OF-WAY LINE OF HARTS ROAD (AN 80 FOOT RIGHT-OF-WAY) AS NOW LAID OUT AND IN USE: THENCE SOUTH 03°18"29" WEST, ALONG SAID EASTERLY RIGHT-OF-WAY LINE, A DISTANCE OF 45.00 FEET TO THE POINT OF BEGINNING.

CONTAINING 0.5449 ACRES MORE OR LESS.

<u>9.</u>~~ MICHAEL A. MANZIE, P.L.S.

FLORIDA REGISTRATION NO. 4069 JOS NO. 16509

> 117 SOUTH 9TH STREEF, FERNANDINA BEACH, FL 32034 OFFICE (904) 491-5700 • FAX (904) 491-5777 • TOLL FREE (888) 832-7730 www.manzieanddrake.com SHEET & OF 2



QUIT-CLAIM DEED

Pages 6 Doc Type D, Recorded 06/16/2010 at 03:03 PM, John A Crawford, Nassau County Clerk of Circuit Court Deed Doc. \$0.70 Rec. Fee \$52.50 #2

MADE THIS 14th day of May , 2010,

between: HARTS ROAD, LLC, A FLORIDA LIMITED LIABILIY COMPANY,

whose address is: 1610 South 8th Street Fernandina Beach, Florida 32034

Grantor,

and **BOARD OF COUNTY COMMISSIONERS OF NASSAU COUNTY**, FLORIDA, a political subdivision of the State of Florida

whose address is: 96135 Nassau Place, Suite 1, Yulee, Florida 32097. Fernandina-Beach, Florida-32034

Grantee.

WITNESSETH: That the Grantor, for and in consideration of the sum of TEN AND NO/100 DOLLARS (\$10.00), and other good and valuable consideration, in hand paid by the Grantee, the receipt whereof is hereby acknowledged, has remised, released and quit-claimed, and by these presents does remise, release and quit-claim unto the Grantee, and Grantee's successors and assigns forever, the following described land, situate, lying and being in the County of Nassau, State of Florida, to wit:

All that certain lot, piece or parcel of land situate, lying and being in the County of Nassau and State of Florida and being further described as follows:

SEE EXHIBIT A, ATTACHED HERETO AND MADE A PART HEREOF BY THIS REFERENCE. PARCEL NUMBER:

This conveyance is made without consideration to a political subdivision of the State of Florida, and only minimum State of Florida documentary Stamps are affixed.

SUBJECT TO COVENANTS AND RESTRICTIONS of record, if any, AND to taxes accruing subsequent to December 31, 2009.

TO HAVE AND TO HOLD the same together with all and singular the appurtenances thereunto belonging or in anywise appertaining, and all the estate, right, title, interest, lien, equity and claim whatsoever of the Grantor, either in law or equity, to the only proper use, benefit and behoof of the Grantee, and Grantee's successors and assigns forever.

IN WITNESS WHEREOF, the Grantor has caused this instrument to be executed on the day and year first above written.

SIGNED AND SEALED IN OUR PRESENCE:

Shanna D. mcKashle

and 1 usser A. MOREISSEY

HARTS ROAD, LLC, a Florida limited liability company

By: D. F. MILLER INVESTMENTS, INC., a Florida Corporation, its Manager

By: David F. Miller. Jr., President

STATE OF FLORIDA COUNTY OF NASSAU

The foregoing instrument was acknowledged before me this 14 day of ______, 2010, by David F. Miller, Jr., President of D. F. Miller Investments, Inc., a Florida corporation, the Manager of HARTS ROAD, LLC, a Florida limited liability company, who is personally known to me or who produced ______ as identification.



m X Kast Name: (MARY J. GASE:N

Notary Public, State of Florida My Commission Expires: Nov 14,2010

LEGAL DESCRIPTION POND / DRAINAGE TRACT PREPARED FOR NASSAU COUNTY FEBRUARY 23, 2010

A PORTION OF THE JOHN LOWE MILL GRANT, SECTION 42, TOWNSHIP 2 NORTH, RANGE 27 EAST, NASSAU COUNTY, FLORIDA, BEING MORE PARTICULARLY DESCRIBED AS FOLLOWS:

BEGIN AT THE INTERSECTION OF THE SOUTHERLY RIGHT-OF-WAY LINE OF WILLIAM BURGESS ROAD (A 100 FOOT RIGHT-OF-WAY) DESCRIBED IN OFFICIAL RECORDS BOOK 1049, PAGES 1753 THROUGH 1755, OF THE PUBLIC RECORDS OF NASSAU COUNTY, FLORIDA AND THE EASTERLY RIGHT-OF-WAY LINE OF HARTS ROAD (AN 80 FOOT RIGHT-OF-WAY) AS NOW LAID OUT AND IN USE; THENCE NORTH 89°11'09" EAST. ALONG THE SOUTHERLY RIGHT-OF-WAY LINE OF SAID WILLIAM BURGESS ROAD, A DISTANCE OF 164.54 FEET; THENCE SOUTH 00°48'51" EAST A DISTANCE OF 122.74 FEET: TO THE BEGINNING OF A CURVE CONCAVE TO THE NORTHEAST HAVING A RADIUS OF 25.00 FEET; THENCE SOUTHERLY AND EASTERLY ALONG THE ARC OF SAID CURVE THROUGH A CENTRAL ANGLE OF 80°22'14", AN ARC DISTANCE OF 35.07 FEET AND BEING SUBTENDED BY A CHORD BEARING SOUTH 40°59'58" EAST A DISTANCE OF 32.26 FEET; THENCE SOUTH 81°11'05" EAST A DISTANCE OF 367.94 FEET TO THE BEGINNING OF A CURVE CONCAVE TO THE SOUTHWEST HAVING A RADIUS OF 119.00 FEET; THENCE SOUTHEASTERLY ALONG THE ARC OF SAID CURVE THROUGH A CENTRAL ANGLE OF 44°16'55", AN ARC DISTANCE OF 91.97 FEET AND BEING SUBTENDED BY A CHORD BEARING SOUTH 59°0238" EAST A DISTANCE OF 89.70 FEET: THENCE SOUTH 36°54'10" EAST A DISTANCE OF 33.57 FEET TO THE BEGINNING OF A CURVE CONCAVE TO THE WEST HAVING A RADIUS OF 54.00 FEET; THENCE SOUTHERLY ALONG THE ARC OF SAID CURVE THROUGH A CENTRAL ANGLE OF 53°20'33", AN ARC DISTANCE OF 50.27 FEET AND BEING SUBTENDED BY A CHORD REARING SOUTH 10°13'54" EAST A DISTANCE OF 48.48 FEET; THENCE SOUTH 16°26'22" WEST A DISTANCE OF 8.64 FEET; THENCE SOUTH 27"32'03" WEST A DISTANCE OF 3.94 FEET, TO THE BEGINNING OF A CURVE CONCAVE TO THE NORTHWEST HAVING A RADIUS OF 54.00 FEET; THENCE SOUTHERLY AND WESTERLY ALONG THE ARC OF SAID CURVE THROUGH & CENTRAL ANGLE OF \$2°14'43", AN ARC DISTANCE OF 77,51 FEET AND BEING SUBTENDED BY A CHORD BEARING SOUTH 68°39'25* WEST A DISTANCE OF 71.03 FEET; THENCE NORTH 70°13'14" WEST A DISTANCE OF 45.52 FEET: THENCE NORTH 72°11'03" WEST A DISTANCE OF 34.19 FEET TO THE BEGINNING OF A CURVE CONCAVE TO THE SOUTH HAVING A RADIUS OF 16.00 FEET; THENCE WESTERLY ALONG THE ARC OF SAID CURVE THROUGH A CENTRAL ANGLE OF 42°43'34", AN ARC DISTANCE OF 11.93 FEET AND BEING SUBTENDED BY A CHORD BEARING SOUTH 86°27'10" WEST A DISTANCE OF 11.66 FEET: THENCE SOUTH 65°05'23" WEST A DISTANCE OF 7.73 FEET TO THE BEGINNING OF A CURVE CONCAVE TO THE NORTH HAVING A RADIUS OF 119.00 FEET; THENCE WESTERLY ALONG THE ARC OF SAID CURVE THROUGH A

> 117 SOUTH 9TH STREET, FERNANDINA BEACH, FL 32034 OFFICE (904) 491-5700 • FAN (904) 491-5777 • TOLL FREE (888) 832-7730 www.manzieanddrake.com

SHEET I OF Y

CENTRAL ANGLE OF 20°01'16", AN ARC DISTANCE OF 41.58 FEET AND BEING SUBTENDED BY A CHORD BEARING SOUTH 75°06'01" WEST A DISTANCE OF 41.37 FEET; THENCE SOUTH 85°06'39" WEST A DISTANCE OF 32.03 FEET TO THE BEGINNING OF A CURVE CONCAVE TO THE SOUTHEAST HAVING A RADIUS OF 16.00 FEET, THENCE SOUTHWESTERLY ALONG THE ARC OF SAID CURVE THROUGH A CENTRAL ANGLE OF 36°27'51", AN ARC DISTANCE OF 10.18 FEET AND BEING SUBTENDED BY A CHORD BEARING SOUTH 66°52'43" WEST A DISTANCE OF 10.01 FEET: THENCE SOUTH 48°38'48"WEST A DISTANCE OF 28.45 FEET TO THE BEGINNING OF A CURVE CONCAVE TO THE SOUTHEAST HAVING A RADIUS OF 81.00 FEET, THENCE SOUTHWESTERLY ALONG THE ARC OF SAID CURVE THROUGH & CENTRAL ANGLE OF 09°06'02", AN ARC DISTANCE OF 12.87 FEET AND BEING SUBTENDED BY A CHORD BEARING SOUTH 44°05'47" WEST A DISTANCE OF (2.85 FEET; THENCE SOUTH 39°32'45" WEST A DISTANCE OF 52.11 FEET TO THE BEGINNING OF A CURVE CONCAVE TO THE NORTH HAVING A RADIUS OF 54.00 FEET: THENCE SOUTHWESTERLY ALONG THE ARC OF SAID CURVE THROUGH A CENTRAL ANQLE OF 40°47'20", AN ARC DISTANCE OF 38.44 FEET AND BEING SUBTENDED BY A CHORD BEARING SOUTH 59°56'26" WEST A DISTANCE OF 37,64 FEET: THENCE SOUTH 09°06'20" WEST A DISTANCE OF 38.18 FEET; THENCE NORTH 77°04'28" WEST & DISTANCE OF 20.04 FEET; THENCE NORTH 09°06'20" EAST A DISTANCE OF 34.04 FEET; TO A POINT ON A CURVE CONCAVE TO THE NORTH HAVING A RADIUS OF 54.00 FEET; THENCE WESTERLY ALONG THE ARC OF SAID CURVE THROUGH A CENTRAL ANGLE OF 11°32'52", AN ARC DISTANCE OF 10.88 FEET AND BEING SUBTENDED BY A CHORD BEARING NORTH 72°20'07" WEST A DISTANCE OF 10.87 FEET; THENCE NORTH 66°33'41" WEST A DISTANCE OF 23.64 FEET TO THE BEGINNING OF A CURVE CONCAVE TO THE NORTHEAST HAVING A RADIUS OF 269.00 FEET; THENCE NORTHWESTERLY ALONG THE ARC OF SAID CURVE THROUGH A CENTRAL ANGLE OF 10°41'26", AN ARC DISTANCE OF 50.19 FEET AND BEING SUBTENDED BY A CHORD BEARING NORTH 61°12'58" WEST A DISTANCE OF 50.12 FEET; THENCE NORTH 55°52'16" WEST A DISTANCE OF 65.58 FEET TO THE BEGINNING OF A CURVE CONCAVE TO THE NORTHEAST HAVING A RADIUS OF 54.00 FEET; THENCE NORTHWESTERLY ALONG THE ARC OF SAID CURVE THROUGH A CENTRAL ANGLE OF 47"21'47", AN ARC DISTANCE OF 44.64 FEET AND BEING SUBTENDED BY A CHORD BEARING NORTH 32°11'22" WEST A DISTANCE OF 43.38 FEET TO THE POINT OF REVERSE CURVATURE OF A CURVE CONCAVE TO THE SOUTHWEST HAVING A RADIUS OF 16.00 FEEI; THENCE NORTHWESTERLY ALONG THE ARC OF SAID CURVE THROUGH A CENTRAL ANGLE OF 71°14'17", AN ARC DISTANCE OF 19.89 FEET AND BEING SUBTENDED BY A CHORD BEARING NORTH 44°07'37" WEST A DISTANCE OF 18.64 FEET TO THE POINT OF REVERSE CURVATURE OF A CURVE CONCAVE TO THE NORTHEAST HAVING A RADIUS OF 119.00 FEET; THENCE NORTHWESTERLY ALONG THE ARC OF SAID CURVE THROUGH A CENTRAL ANGLE OF 64°53'51", AN ARC DISTANCE OF 134.79 FEET AND BEING SUBTENDED BY A CHORD BEARING NORTH 47*1750" WEST A DISTANCE OF 127.70 FEET; THENCE NORTH 14°50'55" WEST A DISTANCE OF 73.49 FEET TO THE BEGINNING OF A CURVE CONCAVE TO THE SOUTHWEST HAVING A RADIUS OF 81.00 FEET; THENCE NORTHERLY ALONG THE ARC OF SAID CURVE THROUGH A CENTRAL ANGLE OF 14°4706", AN ARC DISTANCE OF 20.90

> 117 SOUTH 9TH STREET, FERNANDINA BEACH, FL 32034 OFFICE (904) 491-5700 • FAX (904) 491-5777 • TOLL FREE (888) 832-7730 www.manziescddake.com

SHEET 2 OF Y

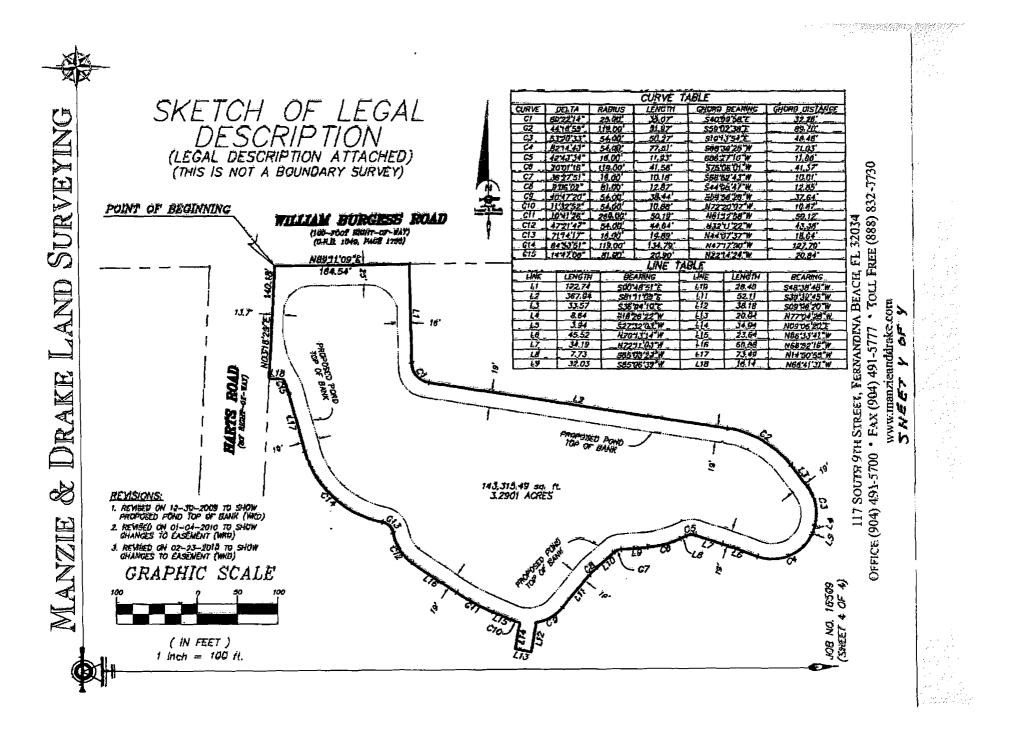
FEET AND BEING SUBTENDED BY A CHORD BEARING NORTH 22°14'24" WEST A DISTANCE OF 20.84 FEET; THENCE NORTH 86°41'31" WEST A DISTANCE OF 16.14 FEET TO INTERSECT THE EASTERLY RIGHT-OF-WAY LINE OF HARTS ROAD (AN 80 FOOT RIGHT-OF-WAY) AS NOW LAID OUT AND IN USE; THENCE NORTH 03°18'29" EAST, ALONG SAID EASTERLY RIGHT-OF-WAY LINE, A DISTANCE OF 140.18 FEET TO THE POINT OF BEGINNING.

CONTAINING 3.2901 ACRES MORE OR LESS.

mil 3: mar

MICHAEL A. MANZIE, P.L.S. FLORIDA REGISTRATION NO. 4069 IOB NO. 16509

> 117 SOUTH 9TH STREET, FERNANDINA BEACH, FL 32034 OFFICE (904) 491-5700 • FAX (904) 491-5777 • TOLL FREE (888) 832-7730 www.nunzicanddrake.com SNEET 3 OF ダ



• , . .

PARTIAL RELEASE OF MORTGAGE

KNOW ALL MEN BY THESE PRESENTS: That BANK OF AMERICA, N.A., the owner and holder of the following mortgages and agreements:

Mortgage, Assignment of Rents, Security Agreement and Fixture Filing, executed by HARTS ROAD, LLC, to BANK OF AMERICA, N.A., dated September 30, 2009 and recorded October 2, 2009 in Official Records Book 1642, page 265, of the public records of Nassau County, Florida;

Mortgage Subordination Agreement between BANK OF AMERICA, N.A. and COMPASS BANK, dated September 3, 2009, and recorded October 2, 2009 in Official Records Book 1642, page 307, of the public records of Nassau County, Florida.

(collectively referred to as the "Mortgage"), upon certain real estate situate in Nassau County, Florida, in consideration of the sum of Ten and NO/100 (\$10.00) Dollars, the receipt of which is hereby acknowledged, does hereby forever release, exonerate and discharge from the lien, operation, force and effect of the above described Mortgage, the following described property situate in Nassau County, Florida, to wit:

SEE EXHIBIT "A" attached hereto and made a part hereof by this reference.

PROVIDED, HOWEVER, that nothing herein contained shall be held or construed to release any other property than that described in this partial release specifically described, from the lien, operation or force and effect of the Mortgage, as modified, nor any rights, remedies or privileges of the owner thereof.

IN WITNESS THEREOF the above named holder and owner of the described Mortgage has caused these presents to be executed on this, the $\underline{\mu}$ day of $\underline{\mu}$, 2010.

necc

HH. 00

BANK OF AMERICA, N.A.

INSTR # 201015859, Book 1683, Page 392 Pages 5 Doc Type PR, Recorded 06/16/2010 at 03:03 PM, John A Crawford, Nassau County Clerk of Circuit Court Rec. Fee \$44.00 #3

Public

My Comm

VBURG

STATE OF FLORIDA COUNTY OF NASSAU

The foregoing by Heater L. Hay	instrume	nt wa,	s ac the		dged before			-	of Ma	- '	10, is
personally known	to me	or	who	has	produced						as
identification, and	who did	l take	an	oath.		_					
					Notary Publi Name of Nota		lic:	ANTINA STATE	Notary		

MY COMMISSION EXPIRES:

LEGAL DESCRIPTION <u>POND / DRAINAGE TRACT</u> PREPARED FOR NASSAU COUNTY FEBRUARY 23, 2010

A PORTION OF THE JOHN LOWE MILL GRANT, SECTION 42, TOWNSHIP 2 NORTH, RANGE 27 EAST, NASSAU COUNTY, FLORIDA, BEING MORE PARTICULARLY DESCRIBED AS FOLLOWS:

BEGIN AT THE INTERSECTION OF THE SOUTHERLY RIGHT-OF-WAY LINE OF WILLIAM BURGESS ROAD (A 100 FOOT RIGHT-OF-WAY) DESCRIBED IN OFFICIAL RECORDS BOOK 1049, PAGES 175J THROUGH 1755, OF THE PUBLIC RECORDS OF NASSAU COUNTY, FLORIDA AND THE EASTERLY RIGHT-OF-WAY LINE OF HARTS ROAD (AN 80 FOOT RIGHT-OF-WAY) AS NOW LAID OUT AND IN USE. THENCE NORTH 89°1 V09" EAST. ALONG THE SOUTHERLY RIGHT-OF-WAY LINE OF SAID WILLIAM BURGESS ROAD, A DISTANCE OF 164.54 FEET; THENCE SOUTH 00°48'51" EAST A DISTANCE OF 122.74 FEET: TO THE BEGINNING OF A CURVE CONCAVE TO THE NORTHEAST HAVING A RADIUS OF 25.00 FEET; THENCE SOUTHERLY AND EASTERLY ALONG THE ARC OF SAID CURVE THROUGH A CENTRAL ANGLE OF 80°22'14". AN ARC DISTANCE OF 35.07 FEET AND BEING SUBTENDED BY A CHORD BEARING SOUTH 40°59'58" EAST A DISTANCE OF 32.26 FEET; THENCE SOUTH 81°11'05" EAST A DISTANCE OF 367.94 FEET TO THE BEGINNING OF A CURVE CONCAVE TO THE SOUTHWEST HAVING A RADIUS OF 119.00 FEET; THENCE SOUTHEASTERLY ALONG THE ARC OF SAID CURVE THROUGH A CENTRAL ANGLE OF 44°16'55", AN ARC DISTANCE OF 91.97 FEET AND BEING SUBTENDED BY A CHORD BEARING SOUTH 59°02'38" EAST A DISTANCE OF 89.70 FEET; THENCE SOUTH 36°54'10" EAST A DISTANCE OF 33.57 FEET TO THE BEGINNING OF A CURVE CONCAVE TO THE WEST HAVING A RADIUS OF 54.00 FEET; THENCE SOUTHERLY ALONG THE ARC OF SAID CURVE THROUGH A CENTRAL ANGLE OF 53°20'33". AN ARC DISTANCE OF 50.27 FEET AND BEING SUBTENDED BY A CHORD REARING SOUTH 10°13'54" EAST A DISTANCE OF 48.48 FEET; THENCE SOUTH 16°26'22" WEST A DISTANCE OF 8.64 FEET; THENCE SOUTH 27"32'03" WEST A DISTANCE OF 3.94 FEET. TO THE BEGINNING OF A CURVE CONCAVE TO THE NORTHWEST HAVING A RADIUS OF 54.00 FEET, THENCE SOUTHERLY AND WESTERLY ALONG THE ARC OF SAID CURVE THROUGH & CENTRAL ANGLE OF 82°14'43", AN ARC DISTANCE OF 77.51 FEET AND BEING SUBTENDED BY A CHORD BEARING SOUTH 68°39'25" WEST A DISTANCE OF 71.03 FEET; THENCE NORTH 70°13'14" WEST A DISTANCE OF 45.52 FEET; THENCE NORTH 72°11'03" WEST A DISTANCE OF 34.19 FEET TO THE BEGINNING OF A CURVE CONCAVE TO THE SOUTH HAVING A RADIUS OF 16.00 FEET; THENCE WESTERLY ALONG THE ARC OF SAID CURVE THROUGH A CENTRAL ANGLE OF 42°43'34", AN ARC DISTANCE OF 11.93 FEET AND BEING SUBTENDED BY A CHORD BEARING SOUTH 86°27'10" WEST A DISTANCE OF 11.66 FEET; THENCE SOUTH 65°05'23" WEST A DISTANCE OF 7.73 FEET TO THE BEGINNING OF A CURVE CONCAVE TO THE NORTH HAVING A RADIUS OF 119.00 FEET; THENCE WESTERLY ALONG THE ARC OF SAID CURVE THROUGH A

> 117 SOUTH 9TH STREET, FERNANDINA BEACH, FL 32034 OFFICE (904) 491-5700 • FAX (904) 491-5777 • TOLL FREE (888) 832-7730 www.manzieanddrake.com SNEET / OF Y

CENTRAL ANGLE OF 20°01'16", AN ARC DISTANCE OF 41.58 FEET AND BEING SUBTENDED BY A CHORD BEARING SOUTH 75°06'01" WEST A DISTANCE OF 41.37 FEET: THENCE SOUTH 85°06'39" WEST A DISTANCE OF 32.03 FEET TO THE BEGINNING OF A CURVE CONCAVE TO THE SOUTHEAST HAVING A RADIUS OF 16.00 FEET; THENCE SOUTHWESTERLY ALONG THE ARC OF SAID CURVE THROUGH A CENTRAL ANOLE OF 36°27'51", AN ARC DISTANCE OF 10.18 FEET AND BEING SUBTENDED BY A CHORD BEARING SOUTH 66°52'43" WEST A DISTANCE OF 10.01 FEET: THENCE SOUTH 48°38'48"WEST & DISTANCE OF 28.45 FEET TO THE BEGINNING OF A CURVE CONCAVE TO THE SOUTHEAST HAVING A RADIUS OF 81.00 FEET; THENCE SOUTHWESTERLY ALONG THE ARC OF SAID CURVE THROUGH A CENTRAL ANGLE OF 09°06'02", AN ARC DISTANCE OF 12.87 FEET AND BEING SUBTENDED BY A CHORD BEARING SOUTH 44º05'47" WEST A DISTANCE OF 12.85 FEET: THENCE SOUTH 39°32'45" WEST A DISTANCE OF 52.11 FEET TO THE BEGINNING OF A CURVE CONCAVE TO THE NORTH HAVING A RADIUS OF 54.00 FEET: THENCE SOUTHWESTERLY ALONG THE ARC OF SAID CURVE THROUGH A CENTRAL ANGLE OF 40°47'20", AN ARC DISTANCE OF 38.44 FEET AND BEING SUBTENDED BY A CHORD BEARING SOUTH 59956'26" WEST A DISTANCE OF 37.64 FEET: THENCE SOUTH 09°06'20" WEST A DISTANCE OF 38.18 FEET: THENCE NORTH 77°04'28" WEST A DISTANCE OF 20.04 FEET; THENCE NORTH 09°06'20" EAST A DISTANCE OF 34.04 FEET; TO A POINT ON A CURVE CONCAVE TO THE NORTH HAVING A RADIUS OF 54.00 FEET; THENCE WESTERLY ALONG THE ARC OF SAID CURVE THROUGH A CENTRAL ANGLE OF 11°32'52", AN ARC DISTANCE OF 10.88 FEET AND BEING SUBTENDED BY A CHORD BEARING NORTH 72°20'07" WEST A DISTANCE OF 10.87 FEET: THENCE NORTH 66°33'41" WEST A DISTANCE OF 23.64 FEET TO THE BEGINNING OF A CURVE CONCAVE TO THE NORTHEAST HAVING A RADIUS OF 269.00 FEET; THENCE NORTHWESTERLY ALONG THE ARC OF SAID CURVE THROUGH A CENTRAL ANGLE OF 10°41'26", AN ARC DISTANCE OF 50.19 FEET AND BEING SUBTENDED BY A CHORD BEARING NORTH 61°12'58" WEST A DISTANCE OF 50.12 FEET; THENCE NORTH 55°52'16" WEST A DISTANCE OF 65.58 FEET TO THE BEGINNING OF A CURVE CONCAVE TO THE NORTHEAST HAVING A RADIUS OF 54.00 FEET; THENCE NORTHWESTERLY ALONG THE ARC OF SAID CURVE THROUGH A CENTRAL ANGLE OF 47-21'47", AN ARC DISTANCE OF 44.64 FEET AND BEING SUBTENDED BY A CHORD BEARING NORTH 32°11'22" WEST A DISTANCE OF 43.38 FEET TO THE POINT OF REVERSE CURVATURE OF A CURVE CONCAVE TO THE SOUTHWEST HAVING A RADIUS OF 16.00 FEET; THENCE NORTHWESTERLY ALONG THE ARC OF SAID CURVE THROUGH A CENTRAL ANGLE OF 71°14'17", AN ARC DISTANCE OF 19.89 FEET AND BEING SUBTENDED BY A CHORD BEARING NORTH 44°07'37" WEST A DISTANCE OF 18.64 FEET TO THE POINT OF REVERSE CURVATURE OF A CURVE CONCAVE TO THE NORTHEAST HAVING A RADIUS OF 119.00 FEET; THENCE NORTHWESTERLY ALONG THE ARC OF SAID CURVE THROUGH A CENTRAL ANGLE OF 64°53'51", AN ARC DISTANCE OF 134.79 FEET AND BEING SUBTENDED BY A CHORD BEARING NORTH 47*1750" WEST A DISTANCE OF 127.70 FEET: THENCE NORTH 14°50'55" WEST A DISTANCE OF 73.49 FEET TO THE BEGINNING OF A CURVE CONCAVE TO THE SOUTHWEST HAVING & RADIUS OF 81.00 FEET, THENCE NORTHERLY ALONG THE ARC OF SAID CURVE THROUGH A CENTRAL ANGLE OF 14°47'06", AN ARC DISTANCE OF 20.90

117 South 9th Street, Fernandina Beach, FL 32034 Office (904) 491-5700 • Fax (904) 491-5777 • Toll Free (888) 832-7730

www.manzieurddrake.com SHEET 2 OF Y

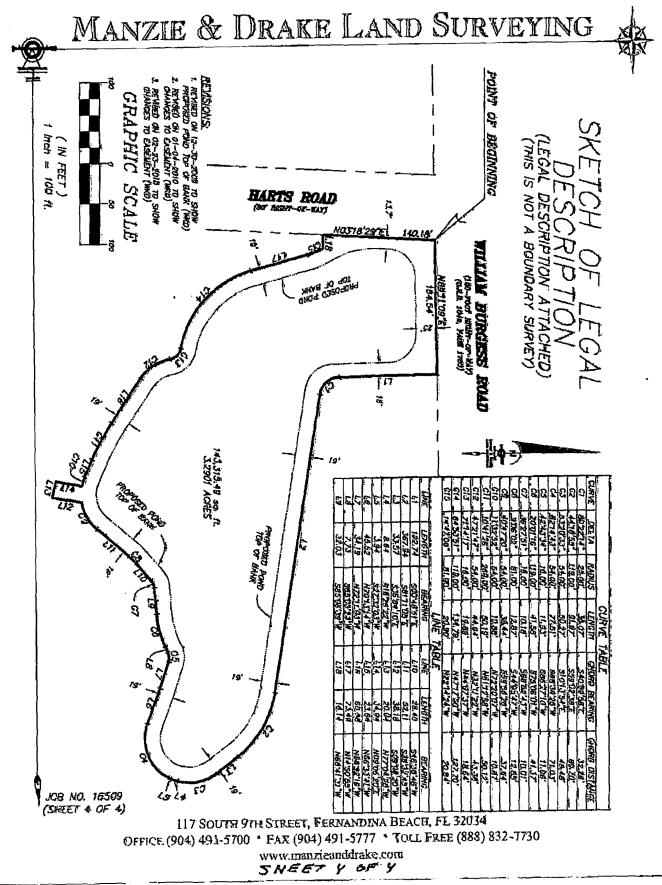
FEET AND BEING SUBTENDED BY A CHORD BEARING NORTH 22°14'24" WEST A DISTANCE OF 20.84 FEET; 'THENCE NORTH 86°41'31" WEST A DISTANCE OF 16.14 FEET TO INTERSECT THE EASTERLY RIGHT-OF-WAY LINE OF HARTS ROAD (AN 80 FOOT RIGHT-OF-WAY) AS NOW LAID OUT AND IN USE; THENCE NORTH 03°18'29" EAST, ALONG SAID EASTERLY RIGHT-OF-WAY LINE, A DISTANCE OF 140.18 FEET TO THE POINT OF BEGINNING.

CONTAINING 3.2901 ACRES MORE OR LESS.

Om

MICHAEL A. MANZIE, P.L.S. FLORIDA REGISTRATION NO. 4069 JOB NO. 16509

> 117 South 9th Street, Fernandina Beach, FL 32034 Office (904) 491-5700 ・ FAX (904) 491-5777 ・ Toll Free (888) 832-7730 www.manzieanddrake.com SHEET 3 OF 5



JOINDER

BANK OF AMERICA, N.A.

THE UNDERSIGNED, an authorized officer of BANK OF AMERICA, N.A., the owner and holder of a mortgage lien on the property described in Exhibit A (Easement Lands) does hereby join and consent to the foregoing Grant of Easement between HARTS ROAD, LLC, as Grantor and BOARD OF COUNTY COMMISIONERS OF NASSAU COUNTY, FLORIDA, as Grantee, to which this Joinder is attached, and to the terms thereof, and the same shall be binding upon Bank of America, N.A., and its successors in title.

BANK OF AMERICA

Witness:

STATE OF FLORIDA)

COUNTY OF NASSAU)

The foregoing instrument was acknowledged before me this 14 day of <u>Non</u>, 2010, by <u>Heather L. Hope</u>, the <u>Vit Preserve</u> of BANK OF AMERICA, N.A., who is personally known to me or who produced ______ as identification.

NorthCarolma Notary Public, State of Elorida

MY COMMISSION EXPIRES:



INSTR # 201015860, Book 1683, Page 397 Pages 3 Doc Type UNK, Recorded 06/16/2010 at 03:03 PM, John A Crawford, Nassau County Clerk of Circuit Court Rec Fee \$27 00 #4

EEGAL DESCRIPTION 15 FOOT DRAINAGE EASEMENT PREPARED FOR NASSAU COUNTY FEBRUARY 23, 2010

A STRIP OF LAND 15 FEET IN WIDTH, BEING A PORTION OF THE JOHN LOWE MILL GRANT, SECTION 42, TOWNSHIP 2 NORTH, RANGE 27 EAST, NASSAU COUNTY, FLORIDA, BEING MORE PARTICULARLY DESCRIBED AS FOLLOWS:

BEGIN AT THE INTERSECTION OF THE NORTHELY RIGHT-OF-WAY LINE OF WILLIAM BURGESS ROAD (A 100 FOOT RIGHT-OF-WAY) DESCRIBED IN OFFICIAL RECORDS BOOK 1049, PAGES 1753 THROUGH 1755, OF THE PUBLIC RECORDS OF NASSAU COUNTY, FLORIDA AND THE EASTERLY RIGHT-OF-WAY LINE OF HARTS ROAD (AN 80 FOOT RIGHT-OF-WAY) AS NOW LAID OUT AND IN USE THENCE EASTERLY ALONG SAID NORTHERLY RIGHT-OF-WAY LINE THE FOLLOWING FIVE COURSES; (COURSE NO. 1) NORTH 89°11'09" EAST A DISTANCE OF 329.40 FEET TO THE BEGINNING OF A CURVE CONCAVE TO THE SOUTH HAVING A RADIUS OF 1250.00 FEET; (COURSE NO. 2) EASTERLY ALONG THE ARC OF SAID CURVE TEROUGH A CENTRAL ANGLE OF 15933'04". AN ARC DISTANCE OF 339.27 FEET AND BEING SUBTENDED BY A CHORD BEARING SOUTH 83°02'19" EAST A DISTANCE OF 338.23 FEET; (COURSE NO. 3) SOUTH 75°15'47" EAST A DISTANCE OF 238.57 FEET TO THE BEGINNING OF A CURVE CONCAVE TO THE NORTH HAVING A RADIUS OF 1450.00 FEBT. (COURSE NO. 4) EASTERLY ALONG THE ARC OF SAID CURVE THROUGH A CENTRAL ANGLE OF 08º4734", AN ARC DISTANCE OF 222.52 FEET AND BEING SUBTENDED BY A CHORD BEARING SOUTH 79°39'34" EAST A DISTANCE OF 222.30 FEET; (COURSE NO. 5) SOUTH 84°03'21" EAST A DISTANCE OF 43135 FEET TO INTERSECT THE WESTERLY RIGHT-OF-WAY LINE OF THE CSX RAILROAD (A 200 FOOT RIGHT-OF-WAY) AS NOW LAID OUT AND IN USE; THENCE NORTH 05°55'38" EAST, ALONG SAID WESTERLY RIGHT-OF-WAY LINE OF THE CSX RAILROAD, A DISTANCE OF 15 00 FEET, THENCE WESTERLY ALONG A LINE 15 FEET NORTHERLY OF AND PARALLEL WITH THE NORTHERLY RIGHT-OF-WAY LINE OF SAID WILLIAM BURGESS ROAD THE FOLLOWING FIVE COURSES: (COURSE NO. 1) NORTH 84°03'21" WEST A DISTANCE OF 432.35 FEET TO THE BEGINNING OF A CURVE CONCAVE TO THE NORTH HAVING A RADIUS OF 143500 FEET; (COURSE NO. 2) WESTERLY ALONG THE ARC OF SAID CURVE THROUGH A CENTRAL ANGLE OF 08°47'34", AN ARC DISTANCE OF 270.22 FEET AND BEING SUBTENDED BY A CHORD BEARING NORTH 79°39'34" WEST A DISTANCE OF 220.00 FEET; (COURSE NO. 3) NORTH 75°15'47" WEST A DISTANCE OF 228.57 FEET TO THE BEGINNING OF A CURVE CONCAVE TO THE SOUTH HAVING A RADIUS OF 126500 FEET, (COURSE NO. 4) WESTERLY ALONG THE ARC OF SAID CURVE THROUGH A CENTRAL ANGLE OF 15°33'04", AN ARC DISTANCE OF 343.34 FEET AND BEING SUBTENDED BY A CHORD BEARING NORTH \$3°02'19" WEST A DISTANCE OF 342.29 FEET; (COURSE NO. 5) SOUTH \$9°11'09 WEST A DISTANCE OF 313.38 FEET: THENCE NORTH 03°18'29" EAST A DISTANCE OF 23.96 FEET. THENCE SOUTH 89°11'09" WEST A DISTANCE OF 13.04 FEET TO INTERSECT THE EASTERLY RIGHT-OF-WAY LINE OF HARTS ROAD (AN 80 FOOT RIGHT-OF-WAY) AS NOW LAID OUT AND IN USE; THENCE SOUTH 03°18"29" WEST, ALONG SAID EASTERLY RIGHT-OF-WAY LONG, A DISTANCE OF 45.09 FEET TO THE POINT OF BEGINNING.

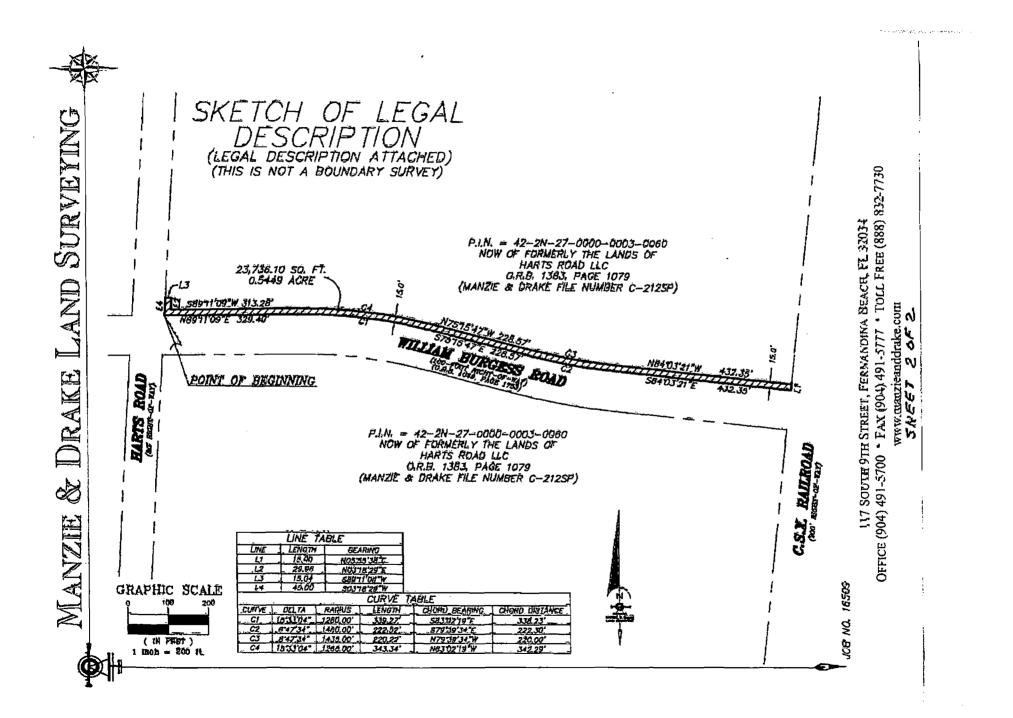
CONTAINING 0.5449 ACRES MORE OR LESS.

0. $\gamma\gamma'$

MICHAEL A. MANZIE, P.L.S. FLORIDA REGISTRATION NO. 4069 JOS NO. 16509

> 117 SOUTH 9TH STREEF, FERNANDINA BEACH, FL 32034 Объесе (904) 491-5700 • БАХ (904) 491-5777 • TOLL FREE (888) 832-7730 «Www.manzieanddrake.com

SNEET 1 OF 2



PARTIAL RELEASE OF MORTGAGE

KNOW ALL MEN BY THESE PRESENTS: That COMPASS BANK, the owner and holder of the following mortgages and agreements:

Mortgage, Security Agreement and Financing Statement executed by HARTS ROAD, LLC, to COMPASS BANK dated January 20, 2006 and recorded January 23, 2006 in Official Records Book 1383, page 1081, of the public records of Nassau County, Florida;

Mortgage And Loan Document Modification Agreement between HARTS ROAD, LLC and COMPASS BANK dated December 9, 2006 and recorded December 15, 2006 in Official Records Book 1465, page 1777, of the public records of Nassau County, Florida;

Second Mortgage And Loan Document Modification Agreement between HARTS ROAD, LLC and COMPASS BANK dated February 1, 2008 and recorded February 20, 2008 in Official Records Book 1551, page 1388, of the public records of Nassau County, Florida.

Third Mortgage And Loan Document Modification Agreement between HARTS ROAD, LLC and COMPASS BANK dated August 1, 2008 and recorded August 19, 2008 in Official Records Book 1581, page 1690, of the public records of Nassau County, Florida.

Fourth Mortgage And Loan Document Modification Agreement between HARTS ROAD, LLC and COMPASS BANK dated March 1, 2009 and recorded March 24, 2009 in Official Records Book 1611, page 995, of the public records of Nassau County, Florida.

Mortgage Subordination Agreement between COMPASS BANK and BANK OF AMERICA, N.A. dated September 3, 2009, and recorded October 2, 2009 in Official Records Book 1642, page 307, of the public records of Nassau County, Florida.

(collectively referred to as the "Mortgage"), upon certain real estate situate in Nassau County, Florida, in consideration of the sum of Ten and NO/100 (\$10.00) Dollars, the receipt of which is hereby acknowledged, does hereby forever release, exonerate and discharge from the lien, operation, force and effect of the above described Mortgage, the following described property situate in Nassau County, Florida, to wit:

SEE EXHIBIT "A", attached hereto and made a part hereof by this reference.

PROVIDED, HOWEVER, that nothing herein contained shall be held or construed to release any other property than that described in this partial release specifically described, from the lien, operation or force and effect of the Mortgage, as modified, nor any rights, remedies or privileges of the owner thereof.

IN WITNESS THEREOF the above named holder and owner of the described Mortgage has caused these presents to be executed on this, the 2/M day of May, 2010.

122.50

Junt Bul Witness: Jungerelen Choal.

COMPASS BANK BY:

INSTR # 201015861, Book 1683, Page 400 Pages 6 Doc Type PR, Recorded 06/16/2010 at 03:03 PM, John A Crawford, Nassau County Clerk of Circuit Court Rec. Fee \$52.50 #5

STATE OF FLORIDA

COUNTY OF NASSAU


The fore oing instrument was by Jury Landowski, t known to me or who has produced	s acknowledged before	me this σ	21 day of May, 2010,
by July Landowski, t	he President	of COMPASS	BANK, who is personally
known to me or who has produced		as	identification, and who
did take an oath.			

Junda L Dolds Notary Public

Name of Notary Public:

MY COMMISSION EXPIRES:

This instrument prepared by: MARSHALL E. WOOD, P.A. 303 Centre Street, Ste. 100 Fernandina Beach, FL 32034



LEGAL DESCRIPTION POND / DRAINAGE TRACT PREPARED FOR NASSAU COUNTY FEBRUARY 23, 2010

A PORTION OF THE JOHN LOWE MILL GRANT, SECTION 42, TOWNSHIP 2 NORTH, RANGE 27 EAST, NASSAU COUNTY, FLORIDA, BEING MORE PARTICULARLY DESCRIBED AS FOLLOWS:

BEGIN AT THE INTERSECTION OF THE SOUTHERLY RIGHT-OF-WAY LINE OF WILLIAM BURGESS ROAD (A 100 FOOT RIGHT-OF-WAY) DESCRIBED IN OFFICIAL RECORDS BOOK 1049, PAGES 1753 THROUGH 1755, OF THE PUBLIC RECORDS OF NASSAU COUNTY, FLORIDA AND THE EASTERLY RIGHT-OF-WAY LINE OF HARTS ROAD (AN 80 FOOT RIGHT-OF-WAY) AS NOW LAID OUT AND IN USE. THENCE NORTH 89°11'09" EAST, ALONG THE SOUTHERLY RIGHT-OF-WAY LINE OF SAID WILLIAM BURGESS ROAD, A DISTANCE OF 164.54 FEET; THENCE SOUTH 00°48'51" EAST A DISTANCE OF 122.74 FEET; TO THE BEGINNING OF A CURVE CONCAVE TO THE NORTHEAST HAVING A RADIUS OF 25.00 FEET; THENCE SOUTHERLY AND EASTERLY ALONG THE ARC OF SAID CURVE THROUGH A CENTRAL ANGLE OF 80°22'14", AN ARC DISTANCE OF 35.07 FEET AND BEING SUBTENDED BY A CHORD BEARING SOUTH 40°59'58" EAST A DISTANCE OF 32.26 FEET; THENCE SOUTH 81°11'05" EAST A DISTANCE OF 367.94 FEET TO THE BEGINNING OF A CURVE CONCAVE TO THE SOUTHWEST HAVING A RADIUS OF 119.00 FEET; THENCE SOUTHEASTERLY ALONG THE ARC OF SAID CURVE THROUGH A CENTRAL ANGLE OF 44°16'55", AN ARC DISTANCE OF 91.97 FEET AND BEING SUBTENDED BY A CHORD BEARING SOUTH 59°0238" EAST A DISTANCE OF 89.70 FEET: THENCE SOUTH 36°54'10" EAST A DISTANCE OF 33.57 FEET TO THE BEGINNING OF A CURVE CONCAVE TO THE WEST HAVING A RADIUS OF 54.00 FEET: THENCE SOUTHERLY ALONG THE ARC OF SAID CURVE THROUGH A CENTRAL ANGLE OF 53°20'33", AN ARC DISTANCE OF 50.27 FEET AND BEING SUBVENDED BY A CHORD REARING SOUTH 10°13'54" EAST A DISTANCE OF 48.48 FEET; THENCE SOUTH 16'26'22" WEST A DISTANCE OF 8.64 FEET: THENCE SOUTH 27⁴32'03" WEST A DISTANCE OF 3.94 FEET, TO THE BEGINNING OF A CURVE CONCAVE TO THE NORTHWEST HAVING A RADIUS OF 54.00 FEET; THENCE SOUTHERLY AND WESTERLY ALONG THE ARC OF SAID CURVE THROUGH A CENTRAL ANGLE OF 82°14'43", AN ARC DISTANCE OF 77.51 FEET AND BEING SUBTENDED BY A CHORD BEARING SOUTH 68°39'25* WEST A DISTANCE OF 71.03 FEET; THENCE NORTH 70°13'14" WEST A DISTANCE OF 45.52 FEET; THENCE NORTH 72°11'03" WEST A DISTANCE OF 34.19 FEET TO THE BEGINNING OF A CURVE CONCAVE TO THE SOUTH HAVING A RADIUS OF 16.00 FEET: THENCE WESTERLY ALONG THE ARC OF SAID CURVE THROUGH A CENTRAL ANGLE OF 42°43'34", AN ARC DISTANCE OF 11.93 FEET AND BEING SUBTENDED BY A CHORD BEARING SOUTH 86°27'10" WEST A DISTANCE OF 11.66 FEET: THENCE SOUTH 65°05'23" WEST A DISTANCE OF 7.73 FEET TO THE BEGINNING OF A CURVE CONCAVE TO THE NORTH HAVING A RADIUS OF 119.00 FEET; THENCE WESTERLY ALONG THE ARC OF SAID CURVE THROUGH A

117 SOUTH 9TH STREET, FERNANDRNA BEACH, FL 32034 OFENCE (904) 491-5700 • FAN (904) 491-5777 • TOLL FREE (888) 832-7730 www.manzieanddrake.com

SHEET 1 OF Y

CENTRAL ANGLE OF 20°01'16", AN ARC DISTANCE OF 41.58 FEET AND BEING SUBTENDED BY A CHORD BEARING SOUTH 75°06'01" WEST A DISTANCE OF 41.37 FEET; THENCE SOUTH 85°06'39" WEST A DISTANCE OF 32.03 FEET TO THE BEGINNING OF A CURVE CONCAVE TO THE SOUTHEAST HAVING A RADIUS OF 16.00 FEET; THENCE SOUTHWESTERLY ALONG THE ARC OF SAID CURVE THROUGH A CENTRAL ANOLE OF 36°27'51", AN ARC DISTANCE OF 10.18 FEET AND BEING SUBTENDED BY A CHORD BEARING SOUTH 66*52'43" WEST A DISTANCE OF 10.01 FEET; THENCE SOUTH 48°38'48"WEST A DISTANCE OF 28.45 FEET TO THE **BEGINNING OF A CURVE CONCAVE TO THE SOUTHEAST HAVING A RADIUS OF** 81.00 FEET; THENCE SOUTHWESTERLY ALONG THE ARC OF SAID CURVE THROUGH & CENTRAL ANGLE OF 09°06'02", AN ARC DISTANCE OF 12.87 FEET AND BEING SUBTENDED BY A CHORD BEARING SOUTH 44°05'47" WEST A DISTANCE OF 12.85 FEET; THENCE SOUTH 39°32'45" WEST A DISTANCE OF 52.11 FEET TO THE BEGINNING OF A CURVE CONCAVE TO THE NORTH HAVING A RADIUS OF 54.00 FEET: THENCE SOUTHWESTERLY ALONG THE ARC OF SAID CURVE THROUGH A CENTRAL ANGLE OF 40°47'20", AN ARC DISTANCE OF 38.44 FEET AND BEING SUBTENDED BY A CHORD BEARING SOUTH 59°56'26" WEST A DISTANCE OF 37.64 FEET: THENCE SOUTH 09°06'20" WEST A DISTANCE OF 38,18 FEET: THENCE NORTH 77°04'28" WEST A DISTANCE OF 20.04 FEET; THENCE NORTH 09°06'20" EAST A DISTANCE OF 34.04 FEET; TO A POINT ON A CURVE CONCAVE TO THE NORTH HAVING A RADIUS OF 54.00 FEET; THENCE WESTERLY ALONG THE ARC OF SAID CURVE THROUGH A CENTRAL ANGLE OF 11°32'52", AN ARC DISTANCE OF 10.88 FEET AND BEING SUBTENDED BY A CHORD BEARING NORTH 72°20'07" WEST A DISTANCE OF 10.87 FEET: THENCE NORTH 66°33'41" WEST A DISTANCE OF 23.64 FEET TO THE BEGINNING OF A CURVE CONCAVE TO THE NORTHEAST HAVING A RADIUS OF 269.00 FEET; THENCE NORTHWESTERLY ALONG THE ARC OF SAID CURVE THROUGH A CENTRAL ANGLE OF 10°41'26", AN ARC DISTANCE OF 50.19 FEET AND BEING SUBTENDED BY A CHORD BEARING NORTH 61°12'58" WEST A DISTANCE OF 50.12 FEET; THENCE NORTH 55°52'16" WEST A DISTANCE OF 65.58 FEET TO THE BEGINNING OF A CURVE CONCAVE TO THE NORTHEAST HAVING A RADIUS OF 54.00 FEET; THENCE NORTHWESTERLY ALONG THE ARC OF SAID CURVE THROUGH A CENTRAL ANGLE OF 47-21'47", AN ARC DISTANCE OF 44.64 FEET AND BEING SUBTENDED BY A CHORD BEARING NORTH 32°11'22" WEST A DISTANCE OF 43.38 FEET TO THE POINT OF REVERSE CURVATURE OF A CURVE CONCAVE TO THE SOUTHWEST HAVING A RADIUS OF 16.00 FEET; THENCE NORTHWESTERLY ALONG THE ARC OF SAID CURVE THROUGH A CENTRAL ANGLE OF 71°14'17', AN ARC DISTANCE OF 19.89 FEET AND BEING SUBTENDED BY A CHORD BEARING NORTH 44°07'37" WEST A DISTANCE OF 18.64 FEET TO THE POINT OF REVERSE CURVATURE OF A CURVE CONCAVE TO THE NORTHEAST HAVING A RADIUS OF 119.00 FEET; THENCE NORTHWESTERLY ALONG THE ARC OF SAID CURVE THROUGH A CENTRAL ANGLE OF 64°53'51", AN ARC DISTANCE OF 134.79 FEET AND BEING SUBTENDED BY A CHORD BEARING NORTH 47*1750" WEST A DISTANCE OF 127.70 FEET; THENCE NORTH 14°50'55" WEST A DISTANCE OF 73.49 FEET TO THE BEGINNING OF A CURVE CONCAVE TO THE SOUTHWEST HAVING A RADIUS OF 81.00 FEET; THENCE NORTHERLY ALONG THE ARC OF SAID CURVE THROUGH A CENTRAL ANGLE OF 14º4706", AN ARC DISTANCE OF 20.90

117 SOUTH 9TH STREET, FERNANDINA BEACH, FL 32034 OFFICE (904) 491-5700 • FAX (904) 491-5777 • TOLL FREE (888) 832-7730

www.manziezoddrake.com SHEFT 2 OF Y

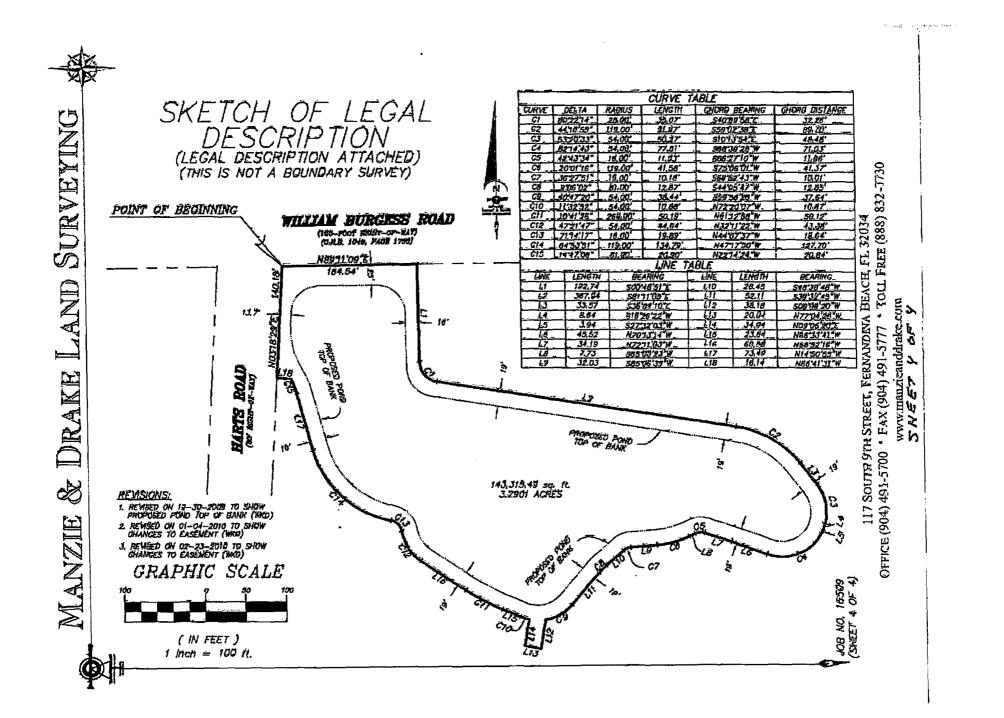
FEET AND BEING SUBTENDED BY A CHORD BEARING NORTH 22°14'24" WEST A DISTANCE OF 20.84 FEET; THENCE NORTH 86°41'31" WEST A DISTANCE OF 16.14 FEET TO INTERSECT THE EASTERLY RIGHT-OF-WAY LINE OF HARTS ROAD (AN 80 FOOT RIGHT-OF-WAY) AS NOW LAID OUT AND IN USE; THENCE NORTH 03°18'29" EAST, ALONG SAID EASTERLY RIGHT-OF-WAY LINE, A DISTANCE OF 140.18 FEET TO THE POINT OF BEGINNING.

CONTAINING 3.2901 ACRES MORE OR LESS.

l_ O. man rase

MICHAEL A. MANZIE, P.L.S. FLORIDA REGISTRATION NO. 4069 JOB NO. 16509

> 117 SOUTH 9TH STREET, FERNANDINA BEACH, FL 32034 OFFICE (904) 491-5700 • FAX (904) 491-5777 • TOLL FREE (888) 832-7730 www.manzieanddrake.com האדבר 3 סד לי



• . .

JOINDER

COMPASS BANK


THE UNDERSIGNED, an authorized officer of COMPASS BANK, the owner and holder of a mortgage lien on the property described in Exhibit A (Easement Lands) does hereby join and consent to the foregoing Grant of Easement between HARTS ROAD, LLC, as Grantor, and BOARD OF COUNTY COMMISIONERS OF NASSAU COUNTY, FLORIDA, as Grantee, to which this Joinder is attached, and to the terms thereof, and the same shall be binding upon Compass Bank and its successors in title.

COMPAS BANK By: res

STATE OF FLORIDA)

COUNTY OF NASSAU)

The foregoing instrument was acknowledged before me this 21 day of <u>may</u>, 2010, by <u>Jerny Landowski</u>, the <u>of COMPASS BANK</u>, who is personally known to me or who produced <u>as identification</u>.



Notary Public, State of Florida MY COMMISSION EXPIRES:

> INSTR # 201015862, Book 1683, Page 406 Pages 3 Doc Type UNK, Recorded 06/16/2010 at 03:03 PM, John A Crawford, Nassau County Clerk of Circuit Court Rec. Fee \$27.00 #6

LEGAL DESCRIPTION 15 FOOT DRAINAGE EASEMENT PREPARED FOR NASSAU COUNTY FEBRUARY 23, 2010

A STRIP OF LAND 15 FEET IN WIDTH, BEING A PORTION OF THE JOHN LOWE MILL GRANT, SECTION 42, TOWNSHIP 2 NORTH, RANGE 27 EAST, NASSAU COUNTY, FLORIDA, BEING MORE PARTYCULARLY DESCRIBED AS FOLLOWS:

BEGEN AT THE INTERSECTION OF THE NORTHRLY RIGHT-OF-WAY LINE OF WILLIAM BURGESS ROAD (A 100 FOOT RIGHT-OF-WAY) DESCRIBED IN OFFICIAL RECORDS BOOK 1049, PAGES 1753 THROUGH 1751, OF THE PUBLIC RECORDS OF NASSAU COUNTY, FLORIDA AND THE EASTERLY RIGHT-OF-WAY LEVE OF FRARTS ROAD (AN 80 FOOT RIGHT-OF-WAY) AS NOW LAID OUT AND IN USE: THENCE EASTERLY ALONG SAID NORTHERLY RIGHT-OF-WAY LINE THE FOLLOWING FIVE COURSES: (COURSE NO. 1) NORTH 89°11'09" EAST A DISTANCE OF 329.40 FEET TO THE BEGINNING OF A CURVE CONCAVE TO THE SOUTH HAVING A RADIUS OF 1250.00 FEET; (COURSE NO. 2) EASTERLY ALONG THE ARC OF SAID CURVE THROUGH A CENTRAL ANGLE OF 15°33'04", AN ARC DISTANCE OF 139.17 FEET AND BEING SUBTENDED BY A CHORD BEARING SOUTH 83°02'19" EAST A DISTANCE OF 338.23 FEET; (COURSE NO. 3) SOUTH 75°15'47' EAST A DISTANCE OF 228.57 FEET TO THE BEGINNING OF A CURVE CONCAVE TO THE NORTH HAVING A RADIUS OF 1450.00 FEEL (COURSE NO. 4) EASTERLY ALONG THE ARC OF SAID CURVE THROUGH A CENTRAL ANGLE OF 08°47'34", AN ARC DISTANCE OF 222.52 FEET AND BEING SUBTENDED BY A CHORD BEARING SOUTH 79°39'34" EAST A DISTANCE OF 222.30 FEET; (COURSE NO. 5) SOUTH 84°03'21" EAST A DISTANCE OF 43135 FEET TO INTERSECT THE WESTERLY RIGHT-OF-WAY LINE OF THE CSX RAILROAD (A 200 FOOT RIGHT-OF-WAY) AS NOW LAID OUT AND IN USE; THENCE NORTH 05*55'38" EAST, ALONG SAID WESTERLY RIGHT-OF-WAY LINB OF THE CSX RAILROAD, A DISTANCE OF 15.00 FEET, THENCE WESTERLY ALONG A LINE 15 FEET NORTHERLY OF AND PARALLEL WITH THE NORTHERLY RIGHT-OF-WAY LINE OF SAID WILLIAM BURGESS ROAD THE FOLLOWING FIVE COURSES: (COURSE NO. 1) NORTH 84º03'21" WEST A DISTANCE OF 432.35 FEET TO THE BEGINNING OF A CURVE CONCAVE TO THE NORTH MAVING A RADIUS OF 1435.00 FEET; (COURSE NO. 2) WESTERLY ALONG THE ARC OF SAID CURVE THROUGH A CENTRAL ANGLE OF 08°47'34", AN ARC DISTANCE OF 120, 12 FEET AND BEING SUBTENDED BY A CHORD BEARING NORTH 79°39'34' WEST A DISTANCE OF 220.00 FEET; (COURSE NO. 3) NORTH 75°15'47" WEST A DISTANCE OF 228.57 FEET TO THE BEGINNING OF A CURVE CONCAVE TO THE SOUTH HAVING A RADX'S OF 1263.00 FEET, (COURSE NO. 4) WESTERLY ALONG THE ARC OF SAID CURVE THROUGH A CENTRAL ANGLE OF 15°33'04", AN ARC DISTANCE OF 343.34 FEET AND BEING SUBTENDED BY A CHORD BEARING NORTH \$3°02'19' WEST A DISTANCE OF 342.29 FEET; (COURSE NO. 5) SOUTH \$9°11'09 WEST A DISTANCE OF 313.28 FEET; THENCE NORTH 03°18'29" EAST A DISTANCE OF 23.96 FEET, THENCE SOUTH 89°11'09" WEST A DISTANCE OF 15.04 FEET TO INTERSECT THE EASTERLY RIGHT-OF-WAY LINE OF HARTS ROAD (AN 80 FOOT RIGHT-OF-WAY) AS NOW LAID OUT AND IN USE, THENCE SOUTH 03°18°29" WEST, ALONG SAID EASTERLY RIGHT-OF-WAY LINE, A DISTANCE OF 43.00 FEET TO THE POINT OF BEGINNING.

CONTAINING 0.5449 ACRES MORE OR LESS.

l. \mathbf{Y} MICHAEL A. MANZIE, P.L.S.

FLORIDA REGISTRATION NO. 4069 JOS NO. 16509

> 117 SOUTH 9TH STREEF, FERNANDINA BEACH, FL 32034 OFFICE (904) 491-5700 * FAX (904) 491-5777 * TOLL FREE (888) 832-7730 www.manzieanddrake.com SHEET 10F 2

